Districting and Gerrymandering

Andrea Scozzari University Niccolò Cusano

Caen, July 8-12 2014

Andrea Scozzari University Niccolò Cusano Districting and Gerrymandering

Definitions

Political Districting (PD) consists of subdividing a given territory into a fixed number of districts in which the election is performed. A given number of seats, generally established on the basis of the population of the district, is allocated to each district. These seats must be assigned to parties within the district according to the adopted electoral system that rules out how the citizens' votes are transformed into seats.

The PD problem has been studied since the 60's and many different models and techniques have been proposed with the aim of preventing districts' manipulation to favor some specific political party (*gerrymandering*).


Definitions

Given the vote distribution, different district plans may reverse the outcome of an election (see R.J. Dixon and E. Plischke (1950), American Government: Basic Documents and Materials, New York, Van Nostrand.)

Neutral district plans are necessary to oppose partisan manipulation of electoral district boundaries (*gerrymandering*)

The aim is to provide automatic procedures for political districting, designed so as to be as neutral as possible

- 1. A territory divided into 81 elementary units (sites) of equal population
- 2. Each site is colored yellow (40 sites) or orange (41 sites) that constitute the vote distribution
- 3. 9 (uninominal 1 seat at stake) districts must be drawn, each formed by 9 contiguous sites (perfect population equality)



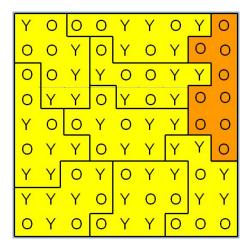
Try to make **Yellow/Orange** party win as many seats as possible!! by drawing 9 districts

글 > - < 글 >

< 17 ▶

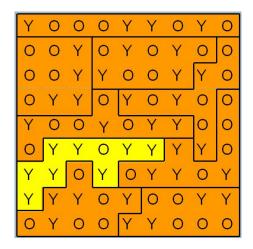
- 3

Try to make **Yellow/Orange** party win as many seats as possible!! by drawing 9 districts



Yellow party wins 8 seats, Orange party wins 1 seat!

Andrea Scozzari University Niccolò Cusano

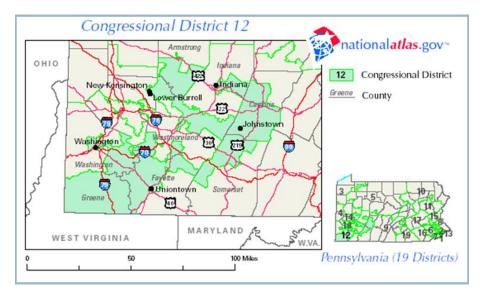


Orange party wins 8 seats, Yellow party wins 1 seat!

Gerrymandering

This was what happened in Massachusetts in 1821 when the governor Elbridge Gerry drew the electoral districts in order to be re-elected. In this way, he was able to take advantage from the territorial subdivision in order to gain seats. This bad malpractice is known as gerrymandering from a particular salamander-shape of one of the districts obtained.





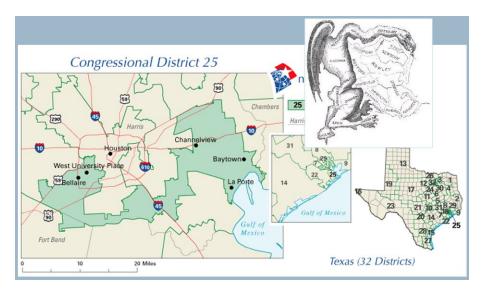
A B F A B F

< □ > < 同 >

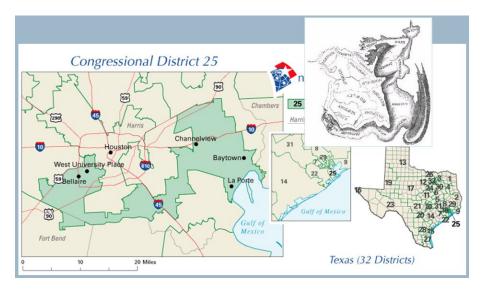


∃ ► < ∃ ►</p>

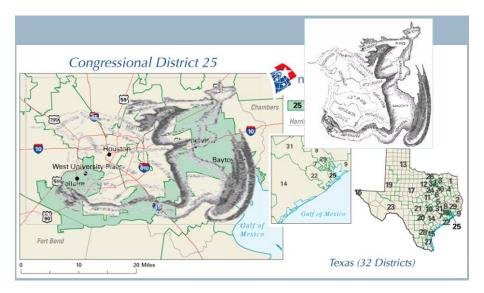
< □ > < 同 >



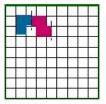
< ロ > < 同 > < 回 > < 回 >



< ロ > < 同 > < 回 > < 回 >




1. *Integrity*: Each territorial unit belongs to only one district and it cannot be split between two different districts.



2. *Contiguity*: A district is formed by a set of geographically contiguous units.

Π	TT		Π
4			
		0.0	
	++		H
		102.8	
		- 22	

3. *Absence of enclaves*: No district can be fully surrounded by another district.



4. *Compactness*: The districts must have *regular* geometric shapes. Octopus- or banana-shaped districts must be avoided.

8	- 6
1	

5. *Population equality*: Districts populations must be as balanced as possible.

э

5. *Population equality*: Districts populations must be as balanced as possible.

There are other PD criteria that are seldom used, among the others we mention:

- the respect of natural boundaries
- fair representation of ethnic minorities
- respect of integrity of communities :

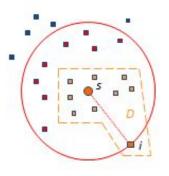
There is the need to define correct indicators to measure the above criteria.

Compactness

The compactness of a district depends on its area, on the distances between territorial units and the district center, the perimeter, the geometrical shape, its length and its width, the district population, and so on.

- 1. Dispersion measures: district area compared with the area of canonical compact figure (for example the circle);
- 2. Perimeter based measures: perimeter compared with area;
- 3. Population measures: district population compared with the population of the smallest compact figure (for example a circle) which contains the whole district.

医下颌 医下颌



This is a measure of compactness of a district D obtained by computing the percentage of sites in the circle centered in the center s of radius d_{is} that do not belong to D (Arcese, Battista, Biasi, Lucertini, Simeone, 1992).

The above index can be refined so as to evaluate compactness also with respect to population since each territorial unit can be weighted by its population.

Let P_h^d be the total population of the units within the circle of radius d, then the compactness index is:

$$\sum_{h=1}^{K} \frac{P_h^d - P_h}{P_h^d}$$

K = the total number of districts

 P_h = the population of district h

Moment of Inertia

Let c be a point in district D. The moment of inertia of district D with respect to c is the weighted sum of the squared distances of all territorial units in D from c. The weight of each distance is given by the population of the corresponding territorial unit.

The moment of inertia is minimized by setting c equal to the center of gravity g of the district.

$$\sum_{i=1}^{n_h} p_i \cdot (d_i^{g_h})^2$$

 n_h = number of units in district h

 $d_i^{g_h}$ = the distance between unit *i* in *h* and the center of gravity of *h*

 p_i = population in the territorial unit *i*

Population Equality

The most popular indexes of population equality are global measures of the distance between the populations of the districts and the mean district population \overline{P} .

$$\frac{\sum_{h=1}^{K} |P_h - \overline{P}|}{K}$$

- K = the total number of districts
- P_h = the population of district h

Population Equality

Other indexes can be built simply by replacing the L_1 norm by other norms:

 $\frac{\sum\limits_{h=1}^{K}(P_h-\overline{P})^2}{K}$

K = the total number of districts

 P_h = the population of district h

21 / 69

Population Equality

Unfortunately, the range of these measures depends on the size of the total population, so relative measures with values in the [0,1] interval are usually preferred (Arcese, Battista, Biasi, Lucertini, Simeone, 1992):

$$\frac{\sum_{h=1}^{K} |P_h - \overline{P}|}{2(K-1)\overline{P}}$$

- K = the total number of districts
- P_h = the population of district h

Population Equality

A very different index is given by the *inverse coefficient of variation* (ICV) (Shubert and Press, 1964)

$$\sqrt{rac{\sum\limits_{h=1}^{K}(rac{P_h}{\overline{P}}-1)^2}{K}}$$

K = the total number of districts

 P_h = the population of district h

Political Districting Problem

Suppose that political districts must be designed for a territory divided into *n* elementary units *population units*. Let k < n be the total number of districts to be obtained; denote by p_i the population resident in unit *i*, i = 1, ..., n. Let $P = \sum_{i=1}^{n} p_i$ be the total population of the territory, and $\overline{P} = \frac{P}{k}$ the average district population

Find a compact partition of a given territory into k connected components such that the weight of each component (i.e., the sum of the weights p_i of the units in the component) is as close as possible to \overline{P} .

▲日▶ ▲□▶ ▲ヨ▶ ▲ヨ▶ ヨー りゅつ

Political Districting Approaches

1. Integer Linear Programming (ILP) approaches

Hess et al. 1965 is considered the earliest Operations Research paper in political districting. The idea is to identify k units representing the centers of the k districts, so that each territorial unit must be assigned to exactly one district center (*Location approach*). Assume d_{ij} the distance between unit i and unit j:

$$\min \sum_{i=1}^{n} \sum_{j=1}^{n} d_{ij}^{2} p_{i} x_{ij}$$

$$\sum_{j=1}^{n} x_{ij} = 1 \qquad i = 1, \dots, n$$

$$\sum_{j=1}^{n} x_{jj} = k \qquad (1)$$

$$a \bar{P} x_{jj} \leq \sum_{i=1}^{n} p_{i} x_{ij} \leq b \bar{P} x_{jj} \qquad j = 1, \dots, n$$

$$x_{ij} \in \{0, 1\}, \qquad i, j = 1, \dots, n$$

ILP Approaches

 $\sum_{i=1}^{n} \sum_{j=1}^{n} d_{ij}^2 p_i x_{ij}$: is a measure of *compactness*.

 $a \bar{P} x_{jj} \leq \sum_{i=1}^{n} p_i x_{ij} \leq b \bar{P} x_{jj}$: measures the *Population equality*, with a < 1 and b > 1 the minimum and the maximum allowable district population fractions.

<u>NOTE</u> The above integer programming model does not consider contiguity of the units belonging to the same district, so that a revision for spatial contiguity is required a posteriori.

▲ 耳 ▶ ▲ 王 ▶ ▲ 王 ● � � �

26 / 69

ILP Approaches

Garfinkel and Nemhauser 1970, proposed a two-phases approach based on a set partitioning technique. In phase I, they generate all possible feasible districts w.r.t. three types of constraints related to contiguity, population equality and compactness, respectively, and denote this set by J;

min
$$\sum_{\substack{j \in J \\ j \in J}} f_j x_j$$
$$\sum_{\substack{j \in J \\ j \in J}} a_{ij} x_j = 1 \qquad i = 1, \dots, n$$
$$\sum_{\substack{j \in J \\ x_j \in \{0, 1\}}} x_j = k$$
$$x_j \in \{0, 1\} \qquad j \in J$$
(2)

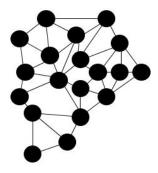
where $f_j = \frac{|P_j - \bar{P}|}{\alpha \bar{P}}$ ($\alpha \in [0, 1]$ is the tolerance percentage of deviation for the population of a district from \bar{P}); $a_{ij} = 1$ if unit *i* is in district *j* and $a_{ij} = 0$ otherwise; $x_j = 1$ if district $j \in J$ is included in the partition.

▲日▼▲□▼▲□▼▲□▼ □ ○○○

ILP Approaches

Network flow approach

Many authors adopt a graph-theoretic model for representing the territory on which districts must be designed. The territory can be represented as a connected *n*-node graph G = (N, E), where the nodes correspond to the elementary territorial units and an edge between two nodes exists if and only if the two corresponding units are neighboring (they share a portion of boundary). The graph G is generally known as *contiguity graph*.



ILP Approaches: Network flow approach

$$\begin{array}{ll} \min & u - l \\ l \leq \sum_{i=1}^{n} p_{i} z_{ih} \leq u \\ \sum_{a \in \delta^{-}(v_{i}^{h})}^{h} f(a) = \sum_{a \in \delta^{+}(v_{i}^{h})}^{h} f(a) \\ f(a) \geq 0 \\ f(a) \geq 0 \\ f(s^{h}, v_{i}^{h}) = \beta y_{ih} \\ \sum_{i=1}^{n} y_{ih} = 1 \\ y_{ih} \in \{0, 1\} \\ \sum_{a \in \delta^{-}(v_{i}^{h})}^{h} f(a) \leq \beta z_{ih} \\ z_{ih} \leq f(v_{i}^{h}, t_{i}), \\ z_{ih} \leq \{0, 1\} \\ z_{ih} \in \{0, 1\} \\ z_{ih} \in \{0, 1\} \\ i = 1, \dots, n \\ i = 1,$$

Andrea Scozzari University Niccolò Cusano

Districting and Gerrymandering

Caen, July 8-12 2014

10

29 / 69

ILP Approaches: Network flow approach

 $\sum_{a \in \delta^{-}(v_{i}^{h})} f(a) = \sum_{a \in \delta^{+}(v_{i}^{h})} f(a); \text{ this is the classical flow balance constraints}$ that guarantees *Contiguity*

 $l \leq \sum_{i=1}^{n} p_i z_{ih} \leq u$; along with the objective function *control* the *Population equality* criterion

The model takes into account integrity, contiguity and population equality, but **compactness** of the districts is not guaranteed.

◆□▶ ◆□▶ ◆三▶ ◆三▶ 三 ののの

Heuristic Approaches

Due to the *computational* difficulty in solving the above models, in the literature alternative *non exact* or *heuristic* solution approaches have been proposed (see Ricca, Scozzari, Simeone 2013 for a comprehensive review, and the references therein).

1. Local Search Techniques They are very general methods which are usually adopted to find solutions for computationally difficult combinatorial problems when an exact algorithm cannot be applied. Some of them are very simple to implement:

- **Multi-Kernel** growth strategy: a district map can be obtained in an incremental fashion. A set of territorial units is generally selected at the beginning as the set of centers (or potential centers) of the districts and the algorithm proceeds by adding neighboring units to the district under construction in order of increasing distance, until a certain population level is reached, and stopping when all units are assigned to some district.

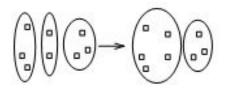
イロト 不得 トイヨト イヨト 二日

Heuristic Approaches

2. Computational Geometry

There is a new class of methods that borrow notions and techniques from the computational geometry area. Specifically, some papers refer to Voronoi regions or diagrams. These methods perform a discretization of the territory and use the (weighted) discrete version of the Voronoi regions. All these techniques are heuristics and generally take into account contiguity, compactness and balance of the populations of the districts. Heuristic Approaches General Strategies







Agglomerative clustering





Location

Multi-kernel growth

Andrea Scozzari University Niccolò Cusano

General Local Search Procedure

Descent algorithm				
1.	Select an initial solution s ;			
2.	While some feasible migration in <i>s</i> exists, do:			
2.1.	try to perform one of the feasible migrations, obtaining a new solution s'. Let $\Delta = f(s') - f(s)$ be the variation of the objective			
	function when going from s to s' ;			
2.2.	if $\Delta \leq 0$:			
	the migration is performed;			
2.3.	else [$\Delta > 0$]:			
	the migration rejected;			
	endif;			
3.	endwhile.			
4. 0	utput the best solution s found up to now.			

Tabu Search

Tabu	search [Glover, 1989 and 1990]
1.	Select an initial solution s ;
2.	Do:
2.1.	generate a set of feasible migrations from s ;
2.1.1.	if there are non-tabu moves which produce a new solution s' such that $\Delta = f(s') - f(s) \le 0$:
	then perform the one with the largest absolute value of Δ ;
2.1.2.	else [every non-tabu move produces a new solution s' such that $\Delta = f(s') - f(s) > 0$]:
	perform the one which produces the lowest $\Delta > 0$; endif;
2.2.	update the tabu list;
3.	until the stopping condition is satisfied.
4.	Output the best solution s found up to now.

æ

< ロ > < 同 > < 回 > < 回 > < 回 > < 回 > < 回 > < 回 > < 回 > < 回 > < 回 > < 回 > < 回 > < 回 > < 回 > < 回 > < 回 > < 回 > < 回 > < 回 > < 回 > < 回 > < 回 > < 回 > < 回 > < 回 > < 回 > < 回 > < 回 > < 回 > < 回 > < 回 > < 回 > < 回 > < 回 > < 回 > < 回 > < 回 > < 回 > < 回 > < 回 > < 回 > < 回 > < 回 > < 回 > < 回 > < 回 > < 回 > < 回 > < 回 > < 回 > < 回 > < 回 > < 回 > < 回 > < 回 > < 回 > < 回 > < 回 > < 回 > < 回 > < 回 > < 回 > < 回 > < 回 > < 回 > < 回 > < 回 > < 回 > < 回 > < 回 > < 回 > < 回 > < 回 > < 回 > < 回 > < 回 > < 回 > < 回 > < 回 > < 回 > < 回 > < 回 > < 回 > < 回 > < 回 > < 回 > < 回 > < 回 > < 回 > < 回 > < 回 > < 回 > < 回 > < 回 > < 回 > < 回 > < 回 > < 回 > < 回 > < 回 > < 回 > < 回 > < 回 > < 回 > < 回 > < 回 > < 回 > < 回 > < 回 > < 回 > < 回 > < 回 > < 回 > < 回 > < 回 > < 回 > < 回 > < 回 > < 回 > < 回 > < 回 > < 回 > < 回 > < 回 > < 回 > < 回 > < 回 > < 回 > < 回 > < 回 > < 回 > < 回 > < 回 > < 回 > < 回 > < 回 > < 回 > < 回 > < 回 > < 回 > < 回 > < 回 > < 回 > < 回 > < 回 > < 回 > < 回 > < 回 > < 回 > < 回 > < 回 > < 回 > < 回 > < 回 > < 回 > < 回 > < 回 > < 回 > < 回 > < 回 > < 回 > < 回 > < 回 > < 回 > < 回 > < 回 > < 回 > < 回 > < 回 > < □ > < □ > < □ > < □ > < □ > < □ > < □ > < □ > < □ > < □ > < □ > < □ > < □ > < □ > < □ > < □ > < □ > < □ > < □ > < □ > < □ > < □ > < □ > < □ > < □ > < □ > < □ > < □ > < □ > < □ > < □ > < □ > < □ > < □ > < □ > < □ > < □ > < □ > < □ > < □ > < □ > < □ > < □ > < □ > < □ > < □ > < □ > < □ > < □ > < □ > < □ > < □ > < □ > < □ > < □ > < □ > < □ > < □ > < □ > < □ > < □ > < □ > < □ > < □ > < □ > < □ > < □ > < □ > < □ > < □ > < □ > < □ > < □ > < □ > < □ > < □ > < □ > < □ > < □ > < □ > < □ > < □ > < □ > < □ > < □ > < □ > < □ > < □ > < □ > < □ > < □ > < □ > < □ > < □ > < □ > < □ > < □ > < □ > < □ > < □ > < □ > < □ > < □ > < □ > < □ > < □ > < □ > < □ > < □ > < □ > < □ > < □ > < □ > < □ > < □ > < □ > < □ > < □ > < □ > < □ > < □ > < □ > < □ > < □ > < □ > < □ > < □ > < □ > < □ > < □ > < □ > < □ > < □ > < □ > < □ > < □ > < □ > < □ > < □ > < □ > < □ > < □ > < □ > < □ > < □ > < □ > < □ > < □ > < □ > < □ > < □ > < □ > < □ > < □ > < □ > < □ > < □ > < □ > < □ > < □ > < □ > < □ > < □ > < □ > < □ > < □ > < □ > < □ > < □ > < □ > < □ >

Old Bachelor Acceptance

1.	Select an initial feasible solution s ;
2.	Fix an initial threshold T_0 .
3.	For $i = 1,, m$:
3.1.	try to perform a feasible migration from s obtaining a new feasible solution s'. Let $\Delta = f(s') - f(s)$ be the
	variation of the objective function when going from 5 to 5';
3.2.	if $\Delta \leq 0$ (downhill move):
	the move is performed;
	$T_{i+1} := T_i - \Delta^-(i);$
3.3.	else [$\Delta > 0$] (uphill move):
	the move is not performed;
	$T_{i+1} := T_i + \Delta^+(i);$
	endif;
	endfor.
4.	Output the best solution 5 found up to now.

э

F. Ricca, A. Scozzari, B. Simeone (2013). Political Districting: from classical models to recent approaches. ANNALS OF OPERATIONS RESEARCH, vol. 204, p. 271-299

Approach	60's	70's	80's	90's	2000's
Multi kernel growth	Vickrey, 1961	Bodin, 1973		Arcese et al., 1992	
Location	Hess et al., 1965		Hojati, 1996 George et al., 1997		
Exact appr.		Garfinkel et el., 1970	Nygreen, 1988	Merhotra et al., 1998	Nemoto and Hotta, 2003; Li et al., 2007
Local search				Bourjolly et al., 1981; Ricca, 1996	Ricca and Simeone, 2008; Bozkaya et al., 2003; Forman and Yue, 2003; Baçao et al., 2005; Yamada, 2009
Comput. geometry					Kalcsics et al., 2005; Ricca et al., 2007, 2008; Miller, 2007

Table 1. PD algorithmic approaches.

Districting and Gerrymandering: an algorithm

Consider:

- a connected contiguity graph G = (V, E), whose nodes represent the territorial units and there is an edge between two nodes if the two corresponding units are neighboring;
- a positive integer r, the number of districts;
- a subset $S \subset V$ of r nodes, called centers (all remaining nodes will be called sites);
- a positive integral node weights *p_i*, representing territorial unit populations;
- positive real distances d_{is} from a site *i* to a center *s*, $\forall i, s$.

イロト 不得 とくほ とくほ とうほう

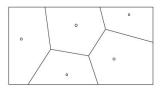
Districting and Gerrymandering:

F. Ricca, A. Scozzari, B. Simeone (2008) Weighted Voronoi region algorithms for political districting, Mathematical and Computer Modelling, vol. 48, 1468-1477.

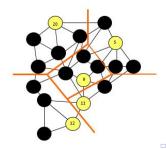
Multiobjective graph-partitioning formulation:

Given the contiguity graph G, partition its set of n nodes into r classes such that the subgraph induced by each class is connected (connected r-partition of G) and a given vector of functions of the partition is minimized.

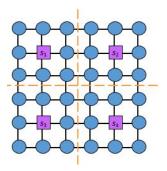
<u>NOTE</u>: Compactness and population equality are generally taken as OBJECTIVES, while integrity, contiguity and absence of enclaves are commonly taken as CONSTRAINTS.



We adopt the traditional graph partitioning formulation and design the district map by drawing the graph Voronoi diagram w.r.t. the distances d_{is} (Discrete Voronoi regions)



If one takes as districts the ordinary Voronoi regions w.r.t. the distances d_{is} , a good compactness is usually achieved.



The district-map obtained by the Voronoi regions is compact, but a poor population balance might ensue!

The *initial Voronoi region* (or diagram) of center a center s is the set of all nodes i such that the closest center to i is s.

In order to re-balance district populations, one would like to promote site migration out of heavier districts (populationwise) and into lighter ones.

Site migration can be performed by considering weighted distances. We consider two different approaches: At a given iteration k of the procedure we (re)-compute:

- Static:
$$d_{is}^k = (frac P_s^{k-1} \overline{P}) d_{is}$$

- dynamic:
$$d_{is}^k = (frac P_s^{k-1} \overline{P}) d_{is}^{k-1}$$

Site migration can be also performed via two other strategies:

- Single transfer: Voronoi regions are calculated at the beginning. At each iteration only one site moves to a new district.
- Full transfer: Voronoi regions are calculated iteratively. At each iteration a number of sites move from its own district to a new one.
- Partial transfer: Voronoi regions are calculated iteratively. Only a particular subset of sites (suitably selected according to some rule) migrates at each iteration.

In particular, the implementation of the single transfer procedure is the following: at iteration k, some district D_t with minimum population, $P_t^{k1} \min\{P_s^{k1} : s = 1, ..., r\}$ is selected as the destination district. Then, a subset of sites, say M, that are candidates for migrating into D_t is selected according to the following rule: site $i \notin D_t$ is a candidate for migrating into D_t if $d_{it}^k = \min\{d_{is}^k : s = 1, ..., r\}$.

Finally, site *i* is chosen for migrating from D_q (the district it belongs to) to D_t if the following two conditions hold:

1.
$$d_{it}^k = \min\{d_{js}^k : j \in M, j \notin D_t\}$$

2. $P_t^k < P_q^k$

The algorithm stops when there is no site i in M that satisfies conditions 1. and 2.

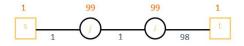
Properties of the strategies

General paradigm of a Voronoi Region Algorithm

```
WEIGHTED VORONOI REGION ALGORITHM
INPUT: G=(V,E), r, p_i \quad \forall i \in V, d_{ii} \quad \forall i, j \in V
OUTPUT: a connected partition of G
          Locate the set S of the r centers in G
1.
2.
           k = 0:
          Let d_{is}^{o} = d_{is}, \forall i \in V - S, \forall s \in S
3.
          Compute the discrete Voronoi regions w.r.t. [d_{in}] (initial district map)
4.
5.
          repeat
             k = k + 1
            update (using either (1) or (2) throughout) the distances d_{i_k}^k, \forall i \in V - S,
            according to P_s^{k-1}, \forall s \in S
            compute the subset M' of sites that are candidates for migrating
            and perform the corresponding migrations
            compute the discrete Voronoi regions w.r.t. \begin{bmatrix} d_{ic}^{k} \end{bmatrix} (current district map)
          until M' is empty
```

Pathologies of the strategies

1. Lack of termination for the dynamic full transfer strategy (loop)



2. An example of lack of contiguity, where all the nodes have the same population and the site-to-center distances are given in the table.



Voronoi regions $\{1,3\}$ and $\{2,4\}$ are perfectly balanced but $\{2,4\}$ is not contiguous!

Andrea Scozzari University Niccolò Cusano

Desirable properties of the strategies

1. Order invariance at each step of the algorithm, the order relation on the sites w.r.t. their distances to any given center *s* does not change:

$$d_{is}^k < d_{js}^k \Leftrightarrow d_{is} < d_{js} \qquad s \in S; i, j \in V \setminus S$$

2. Re-balancing at iteration k site i migrates from D_q to D_t only if $P_t^{k-1} < P_q^{k-1}$

3. Geodesic consistency: at any iteration, if site *j* belongs to district D_s and site *i* lies on the shortest path between *j* and *s*, then *i* also belongs to D_s .

4. Finite termination: the algorithm stops after a finite number of iterations.

イロト 不得 とうせい かほとう ほ

Properties of the strategies

Properties of the Voronoi Region Approaches

Property	Static			Dynamic					
	Single transfer	Path transfer	Full transfer	Single transfer	Path transfer	Full transfer			
Order invariance	Yes	Yes	Yes	Yes	Yes	Yes			
Re-balancing	Yes	Yes	?	Yes	Yes	Yes			
Geodesic consistency	Yes	Yes	Yes	Yes	Yes	Yes			
Finite termination	Yes	Yes	?	Yes	Yes	No			

Properties of the strategies

Different district maps obtained on a rectangular 30 11 grid graph according to different procedures for the location of the *r* centers.

0	1	2	3	4	5	6	7	8	9	10	0	1	2	3	4	5	6	7	8	9	10
11	12	13	14	15	16	17	18	19	20	21	11	12	13	14	15	16	17	18	19	20	21
22	23	24	25	26	27	28	29	30	31	32	22	23	24	25	26	27	28	29	30	31	32
33	34	35	36	37	38	39	40	41	42	43	33	34	35	36	37	38	39	40	41	42	43
44	45	46	47	48	49	50	51	52	53	54	44	45	46	47	48	49	50	51	52	53	54
55	56	57	58	59	60	61	62	63	64	65	55	56	57	58	59	60	61	62	63	64	65
66	67	68	69	70	71	72	73	74	75	76	66	67	68	69	70	71	72	73	74	75	76
77	78	79	80	81	82	83	84	85	86	87	77	78	79	80	81	82	83	84	85	86	87
88	89	90	91	92	93	94	95	96	97	98	88	89	90	91	92	93	94	95	96	97	98
99	100	101	102	103	104	105	106	107	108	109	99	100	101	102	103	104	105	106	107	108	109
110	111	112	113	114	115	116	117	118	119	120	110	111	112	113	114	115	116	117	118	119	120
121	122	123	124	125	126	127	128	129	130	131	121	122	123	124	125	126	127	128	129	130	131
132	133	134	135	136	137	138	139	140	141	142	132	133	134	135	136	137	138	139	140	141	142
143	144	145	146	147	148	149	150	151	152	153	143	144	145	146	147	148	149	150	151	152	153
154	155	156	157	158	159	160	161	162	163	164	154	155	156	157	158	159	160	161	162	163	164
165	166	167	168	169	170	171	172	173	174	175	165	166	167	168	169	170	171	172	173	174	175
176	177	178	179	180	181	182	183	184	185	186	176	177	178	179	180	181	182	183	184	185	186
187	188	189	190	191	192	193	194	195	196	197	187	188	189	190	191	192	193	194	195	196	197
198	199	200	201	202	203	204	205	206	207	208	198	199	200	201	202	203	204	205	206	207	208
209	210	211	212	213	214	215	216	217	218	219	209	210	211	212	213	214	215	216	217	218	219
220	221	222	223	224	225	226	227	228	229	230	220	221	222	223	224	225	226	227	228	229	230
231	232	233	234	235	236	237	238	239	240	241	231	232	233	234	235	236	237	238	239	240	241
242	243	244	245	246	247	248	249	250	251	252	242	243	244	245	246	247	248	249	250	251	252
253	254	255	256	257	258	259	260	261	262	263	253	254	255	256	257	258	259	260	261	262	263
264	265	266	267	268	269	270	271	272	273	274	264	265	266	267	268	269	270	271	272	273	274
275	276	277	278	279	280	281	282	283	284	285	275	276	277	278	279	280	281	282	283	284	285
286	287	288	289	290	291	292	293	294	295	296	286	287	288	289	290	291	292	293	294	295	296
297	298	299	300	301	302	303	304	305	306	307	297	298	299	300	301	302	303	304	305	306	307
308	309	310	311	312	313	314	315	316	317	318	308	309	310	311	312	313	314	315	316	317	318
319	320	321	322	323	324	325	326	327	328	329	319	320	321	322	323	324	325	326	327	328	329

Andrea Scozzari University Niccolò Cusano

Districting and Gerrymandering

Districting algorithms and criteria

PD model	Population equality	Compactness	Contiguity	Other criteria
Vickrey (1961)	*	*	*	*
Bodin (1973)	*	13-11	*	_
Arcese et al. (1992)	*	*	*	*
Hess et al. (1965)	**	*	**	-
Hojati (1996)	**	*	-	\simeq
George et al. (1997)	**	*	-	-
Garfinkel and Nemhauser (1970)	*	*	*	
Nygreen (1988)	*	*	*	*
Mehrotra et al. (1998)	*	*	*	_
Nemoto and Hotta (2003)	*	s=s	*	
Li et al. (2007)	*	*	-	-
Bourjolly et al. (1981)	*	*	**	*
Ricca (1996)	*	*	*	*
Ricca and Simeone (2008)	*	*	*	*
Bozkaya et al. (2003)	*	*	*	*
Forman and Yue (2003)	**	*	*	_
Bação et al. (2005)	*	*	**	-
Yamada (2009)	*	-	*	-
Kalcsics et al. (2005)	*	*	*	-
Ricca et al. (2007, 2008)	*	*	*	-
Miller (2007)	-	*	*	_

Andrea Scozzari University Niccolò Cusano

Partitioning problems

I. Lari, J. Puerto, F. Ricca, A. Scozzari (2014) Partitioning a graph into connected components with fixed centers and optimizing different criteria, to be presented at the 20th Conference of the International Federation of Operational Research Societies (IFORS), Barcelona 13th-18th July 2014.

Problem definitions and notation

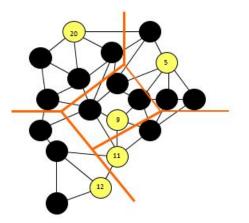
- Let G = (V, E) be a connected graph with a set of *n* vertices *V* and a set of edges *E*. Suppose the subset $S \subset V$ is the set of p = |S| fixed centers, which correspond to service points, while the subset $U = V \setminus S$ is the set of the *np* units/clients to be served.
- We associate an assignment cost $c_{is} \ge 0$ to any pair $i \in U$, $s \in S$, and a weight $w_v \ge 0$ to each $v \in V$. In the general case such costs are assumed to be *flat*, i.e., they are independent from the topology of the network.
- A *p*-centered partition is a partition into p = |S| connected components where each component contains exactly one center.

▲日 ▶ ▲冊 ▶ ▲ 田 ▶ ▲ 田 ▶ ● ● ● ● ●

Partitioning problems

p-centered partition problem

find a *p*-centered partition of the graph optimizing a cost/weight based objective function.



Andrea Scozzari University Niccolò Cusano

Partitioning problems

We study several optimization problems in which we optimize different objective functions, based either on the costs c_{is} , or on the weights w_i , or on both of them.

- 1. The cost-based models are related to different cost-based objectives and optimization is aimed at minimizing such objectives.
- 2. The weight-based models concern with the problems of finding *p*-centered *uniform* and *most uniform* partitions (i.e., Population equality models). Actually, the objective of these problems is to have components of the partition as balanced as possible.

물 문 문 물 문 문 물

53 / 69

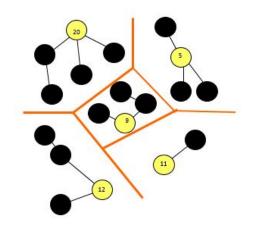
Objective functions

- *p*-centered min-max (*p*MM) partition problem: given a connected graph *G*, the sets $S, U \subset V$ and a cost function *c*, find a *p*-centered partition of *G* that minimizes the maximum assignment cost of a unit $i \in U$ to a center $s \in S$;
- *p*-centered min-range (pMR) partition problem: given a connected graph *G*, the sets *S*, $U \subset V$ and a cost function *c*, find a *p*-centered partition of *G* that minimizes the difference between the maximum and the minimum assignment cost of assigning a unit $i \in U$ to a center $s \in S$;
- *p*-centered min-centdian (*p*MCD) partition problem: given a connected graph *G*, the sets *S*, *U* ⊂ *V* and a cost function *c*, find a *p*-centered partition of *G* that minimizes a convex combination of the maximum and the average cost of assigning a unit *i* ∈ *U* to a center *s* ∈ *S*.

Objective functions

- Capacitated p-centered min-sum (C-pMS) partition problem: given a connected graph G, the sets S, U ⊂ V, a cost function c, a capacity k_s ≥ 0 for each s ∈ S and weights w_v, v ∈ U, find a p-centered partition of G that minimizes the total assignment cost and such that the total weight of a component centered in s does not exceed the capacity k_s of s.
- *p*-centered uniform (*p*U) partition problems: given a connected graph *G*, the sets *S*, *U* ⊂ *V* and a cost function *c*, find a *p*-centered partition of *G* that: (i) minimizes the maximum assignment cost of a component (where the cost of a component is given by the sum of all the assignment costs of its units to the center of the component); (ii) maximizes the minimum assignment cost of a component; (iii) minimizes the difference between the maximum and the minimum cost of a component.

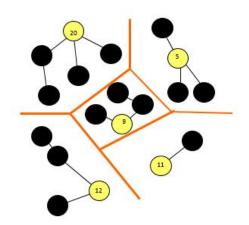
Problem formulation



э

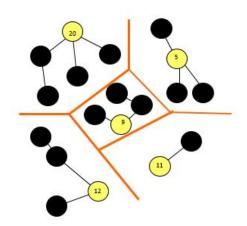
< 17 ▶

Problem formulation



Each component is a minimally connected component (*compactness*) and is a Tree. The set of trees forms a *Spanning Forest F* of G.

Problem formulation



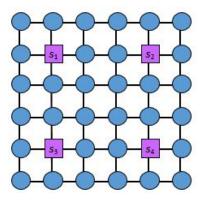
The partitioning problem can be stated as follows:

Find a spanning forest F of G such that each tree in F contains exactly one center and the (given) objective function is minimized.

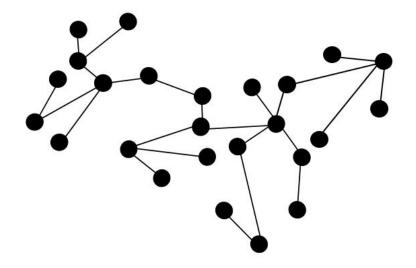
Properties

On general graphs G, the partitioning problem falls into the class of considerably difficult problems (NP-hard problems).

This negative result holds also if we consider special classes of graphs such as the class of bipartite graphs.



When the graph is a tree T = (V, E) the problem is polynomially solvable



Andrea Scozzari University Niccolò Cusano

Districting and Gerrymandering

Caen, July 8-12 2014 59 / 69

The algorithms we propose follow the approach of reducing the given tree T to a set of subtrees $T_1, \ldots, T_j, \ldots, T_q$ such that:

(1) the union of all the T_i 's is equal to the whole tree T;

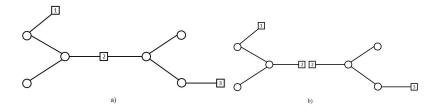
(2) any two subtrees T_k and T_j , $k \neq j$, intersect in at most one node, this node being a center;

(3) S_j is the set of leaves of T_j .

N. Apollonio, I. Lari, J. Puerto, F. Ricca, B.Simeone (2008), Polynomial Algorithms for Partitioning a Tree into Single-Center Subtrees to Minimize Flat Service Costs, Networks, vol. 51, 78-89.

▲日 ▶ ▲冊 ▶ ▲ 田 ▶ ▲ 田 ▶ ● ● ● ● ●

Leaf property



This property allows the problem on T to be reduced, preserving optimality, to a set of independent instances on $T_1, \ldots, T_j, \ldots, T_q$.

Based on the *Leaf property*, we can solve the problem on a single tree T_j , and then repeat the algorithm for all the subtrees obtained after the decomposition.

62 / 69

Based on the *Leaf property*, we can solve the problem on a single tree T_j , and then repeat the algorithm for all the subtrees obtained after the decomposition.

Introduce the following binary variables:

$$y_{is} = \begin{cases} 1, & \text{if unit } i \text{ is assigned to center } s \\ 0, & \text{otherwise.} \end{cases}$$

(4)

 $\begin{array}{ll} \min & f(y_{is}) \\ & y_{is} \leq y_{j(i,s)s} & \forall i \in U, \ s \in S, \ (i,s) \notin E \\ & \sum\limits_{s \in S} y_{is} = 1 & \forall i \in U \\ & y_{is} \in \{0,1\} & \forall i \in U, \ s \in S. \end{array}$ (5)

where we denote by j(i, s) the vertex j that is adjacent to i in the (unique) path from i to s in T. Thus, to guarantee that the components of the p-centered partition are connected, for each pair $i \in U$ and $s \in S$ such that $(i, s) \notin E$, we impose that the vertex j(i, s) is assigned to s whenever $y_{is} = 1$.

Replace the integrality constraints on the y variables, thus obtaining

min $f(y_{is})$ $y_{is} \leq y_{j(i,s)s} \quad \forall i \in U, \ s \in S, \ (i,s) \notin E$ $\sum_{s \in S} y_{is} = 1 \quad \forall i \in U$ $y_{is} \geq 0 \quad \forall i \in U, \ s \in S.$ (6)

Write the model in a more compact form as:

$$\begin{array}{l} \min \quad f(y_{is}) \\ \\ y_{is} \in \mathbf{Q} \end{array} (7) \end{array}$$

65 / 69

 \mathbf{Q} is the set of feasible solutions of the above problem and it is integral, that is, all the vertices of the polytope representing (geometrically) the set of feasible solutions are integers.

This allows the problems to be solved by Linear Programming with time complexity polynomial in the problem dimension.

Example

Consider the *p*-centered min-max partition problem, which is

min $\max_{s \in S} \max_{i \in U} c_{is} y_{is}$ $y_{is} \in \mathbf{Q}$

(8)

To solve the above problem we perform a binary search over all the possible values for the maximum of the objective function $\max_{s \in S} \max_{i \in U} c_{is}y_{is}$, and for each such value, say α , we solve a feasibility problem.

Actually, for a given α , the feasibility problem consists of finding a vector y that satisfies the following constraints

$$y \in \mathbf{Q}$$

$$y_{is} = 0 \quad \text{if } c_{is} > \alpha \quad i \in U, \ s \in S.$$
(9)

The feasibility problem can be also solved by Linear Programming with time complexity polynomial in the problem dimension. The resulting algorithm for solving the above problem is the following

Algorithm 1

- 1. Sort the c_{is} values, $i \in U$, $s \in S$, in non-decreasing order
 - 1.1 Apply a binary search to generate all the possible different values α for the objective function of the problem
 - $1.2\,$ for each α solve the feasibility problem

Capacitated p-centered min-sum (C-pMS) partition problem: given a connected graph G, the sets $S, U \subset V$, a cost function c, a capacity $k_s \geq 0$ for each $s \in S$ and weights $w_v, v \in U$, find a p-centered partition of G that minimizes the total assignment cost and such that the total weight of a component centered in s does not exceed the capacity k_s of s.

Theorem

The capacitated p-centered min-sum problem C-pMS is NP-complete on tree graphs.

Hint: Reduction from the 0-1 Knapsack Problem.